

# How INSPIRE has influenced the redesign of the French topographic database

ISN 17.089



dominique.laurent@ign.fr
INSPIRE conference – September 2017

## Plan

- Context
- INSPIRE influence
- Conclusions



# **GENERAL CONTEXT**





#### **Context**

#### BD UNI v1:

- Current (internal) production database
- Large scale topographic data base (around 10K)
- IGN main data

#### BD UNI v2 project:

- Redesign of data specification and of data production process
  - For various reasons
- Specification work took place in 2016



## **Objectives**

Be more collaborative

Be more reactive – quicker updates

External products closer to production database

Be simpler

BD UNI v2

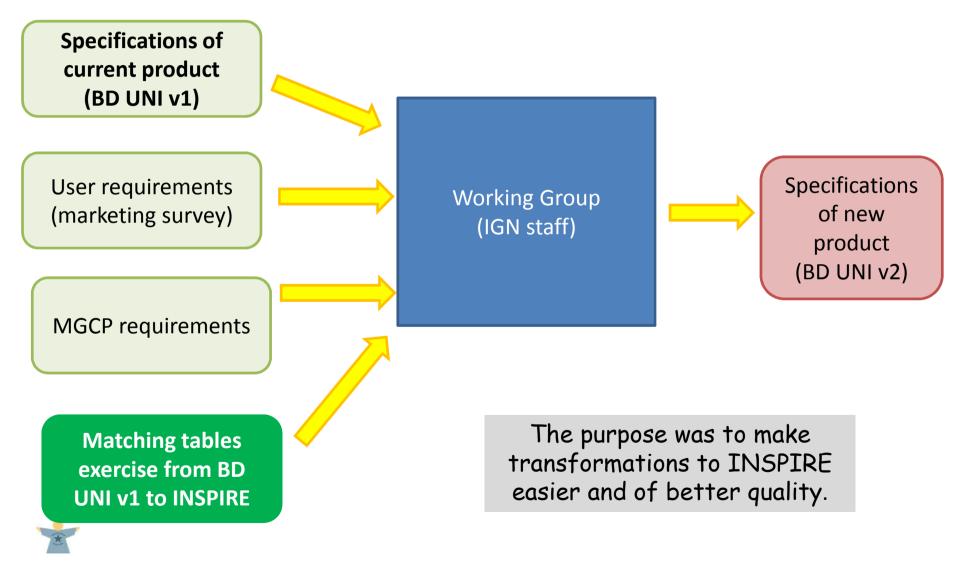
Be richer

Be closer to INSPIRE

Be closer to MGCP (Defense) Fulfil better user requirements



## Methodology



#### **Concerned INSPIRE themes**

- Considered for BD UNI v2: AU, GN, TN, BU
- Themes AD, LC and HY have been considered
  - in other dedicated products
  - with external stakeholders
  - with different methodologies
- Theme US poorly considered for INSPIRE
  - IGN not referent data producer for electric lines
  - No big issues regarding governmental services



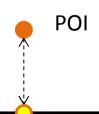
# **INSPIRE INFLUENCE**





## **Avoid wrong transformations**

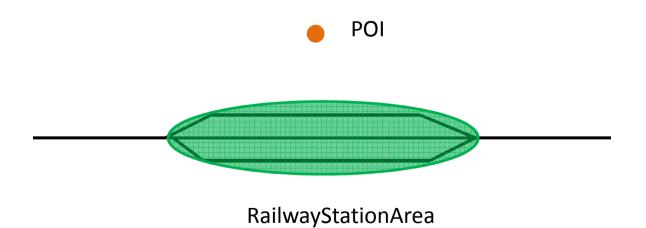
- Railway Station example
  - In BD UNI v1, a point of interest (outside the network)
  - In INSPIRE, it may be a RailwayStationArea or a RailwayStationNode
  - Matching table:
    - Correspondence between our POI and INSPIRE nodes
      - Key feature type in railway network
    - But does not fit with the INSPIRE definition





## **Avoid wrong transformations**

- Railway Station example
  - In BD UNI v2, decision to capture railway stations as areas
  - => correct matching with INSPIRE RailwayStationArea

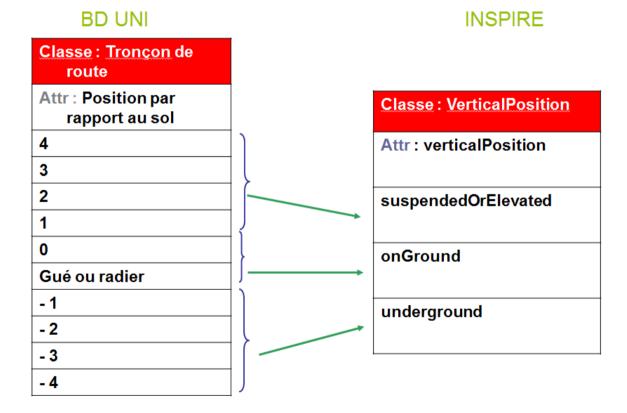




#### **Avoid loss of information**

#### Case 1: VerticalPosition

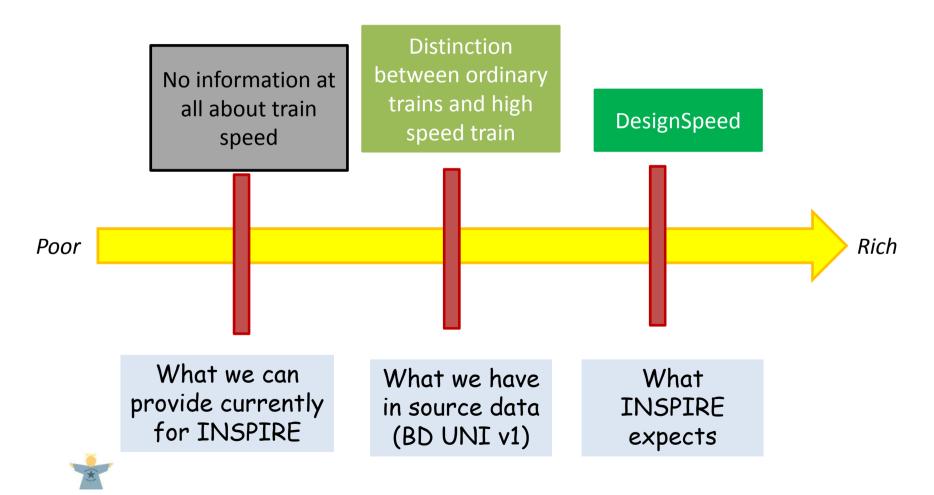
- BD UNI richer than INSPIRE
- But we have what INSPIRE expects
- Not an issue
- No change





#### **Avoid loss of information**

#### Case 2: DesignSpeed



#### **Avoid loss of information**

#### Case 2: DesignSpeed

- BD UNI: we make distinction between
  - Train
  - High speed train
- INSPIRE : DesignSpeed
- IGN decision:
  - No matching => lost of valuable information
  - We have included the DesignSpeed information in specification of new product
     BD UNI v2



We expect potential partnership to get this information



#### Example: administrative hierarchy

Commune
géometrie
nom
code
Code canton
Code arrondissement
Nom arrondissement
Code arrondissement
Nom arrondissement
Code région
Nom région

Attributes of « commune »

Attributes of the upper AU

In existing data, IGN
 provides level 5
 (commune) and
 attributes of upper levels
 are carried by
 "commune" => it is up to

user to build upper levels



In source data, a key feature « Commune » - municipality



- **Example:** administrative hierarchy
  - INSPIRE requires a feature type for each level of AU
  - Current matching rules:
    - Create new features for upper level AU
    - Get their geometry by merging the geometries of lower level
    - Provide unique and persistent identifiers



#### **Example:** administrative hierarchy

IGN has external identifiers for "Commune" ... but not for the upper levels

Decision was to use **thematic identifier** based on SHN (from EuroBoundaryMap) for all levels of AU => complex transformation because of some specificities (e.g. over-sea territories)

AdministrativeUnit		Туре	Transformation	BDUniGE Classe	
Liement	Lien	Туре	Transformation	Classe	
identifier	localid	string	case 1 : ARRONDIS :  "FR"+ "93" + "13" + "3" + ExtractString(NUMINSEE,3,3) where NUMINSEE like "13%"  "FR"+ "11" + "75" + "1" + ExtractString(NUMINSEE,3,3) where NUMINSEE like "69%"  Case 2 : COMMUNE  if (dataset name contains "FR" or dataset name contains "20"), "FR"+ INSEEREG +	Arrondissement municipal/Commune/Arrondissemen Département/Région/Etat	
				IGN	


## **Example:** administrative hierarchy


- Current situation:
  - Complex transformation
  - Confusion between external identifier (inspireld) and thematic identifier
- Decision for new product:
  - Create a feature type for each level of AU
  - Manage in production database a unique and persistent identifier for each feature



- Case of geographical names
  - Lot of information related to geographical name(s) in source data

A feature may have several names in source data









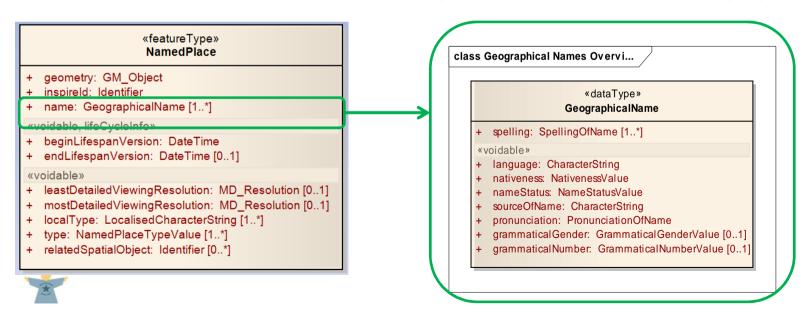
#### Case of geographical names

- Current situation:
  - Lot of information related to geographical name(s) in source data
  - Our old product is in traditional database
    - Fixed multiplicity for attribute values
    - Example:
      - name-1, name-1.status, ...
      - name-2, name-2.status, ....
  - Named places are grouped in a theme "Points of Interest"
  - Advantage:
    - the complex set of attributes applies only to places having a name
    - Easy to manage (on production side)
  - Drawback:
    - The name is carried by a POI and not by the "true" feature
    - Not user-friendly, not in line with INSPIRE





- Case of geographical names
  - Decision for new product:
    - Model close to INSPIRE
      - Named place
      - Carrying unlimited number of names
      - Names described by their spelling and by "metadata" attributes: language, source, status, ...





Plusieurs solutions de modélisation dans la BDUni v2 :

2) Créer un champ unique 'JSON'

Champ JSON : champ de type clé-valeur avec saisie d'un nombre de toponymes illimité

				 Ajouter la 'Sélection', .
Graphie	Origine	Date de validation	Statut	 
le vieil armand	ВОТоро	31/07/1994	Classique	
hartmannswillerkopf	ВОТоро	31/07/1994	Régional	PAI
Hartmannswillerkopf (le vieil armand)	ВОТоро	31/07/1994	Cartographique	Attributs : Toponymie
au vieil armand	EJN		Cadastral	Importance Sélection
le vieil armand ou hartmannswillerkopf	SDIS		Partenarial	

Use of JSON attributes

New tools to be developed to capture and manage this kind of attributes

POI { Importance : 8,

CDB\_Sélection : *GE*,

Commentaire: Blabla,

Toponymie : [ { Statut : Validé,

Graphie : mon lieu-dit,

Source : *BDTopo*, Date : *26/05/2010*,

Validation demandée : - ,

Id\_partenaire : ... },

{ Statut : Collecté,

Graphie: cet endroit,

Source : *Mairie*, Date : *26/05/2010*,

Validation demandée : oui,

Id\_partenaire : ... }, ...

Hierarchic structure in our new product!

... ... ...

IGN

Validé Collecté Partenarial Régional Autre (BAN ?)

STATUT

#### **Enrich our data model**

- **Example:** Buildings
  - Current situation:
    - INSPIRE requires
      - current usenumber of dwellings...
      - date of constructionmaterial of roof
      - number of floorsmaterial of structure
    - This information is also required by our users
    - But is not or poorly available in our current product



#### **Enrich our data model**

- Example: Buildings
  - Decision for new product
    - These attributes are considered as core information.
    - Include these attributes in data model
    - Struggle to get source information
      - Data available in land registry (Cadastre)
      - Integration test was performed
        - technical difficulties to match IGN buildings with land registry ones
        - privacy issues



# **LEARNINGS AND CONCLUSIONS**





## **Modelling approach**

## Data model prepared by Excel tables

Bâti				Besoin(s)	Valeurs de la 'Désignation	
	Etat de l'objet Liste			Inspire / MGCP		
				<sans valeur=""> réellement</sans>		
		[En projet]		idem BDUni		
		[En construction	on]	idem BDUni		
		[En service]		remplace <sans valeur=""></sans>		
		[En ruines] ???		Inspire + MGCP (abandonné, détruit, démantelé, endommagé) MAIS pas si facile		
	Méta-donné	es Unification (		Métadonnées d'appariement concaténées : TA, TX, TY, Id Parcelle, Type BDP, Anc. SG2D, Anc. CLEAB		
	Date de cons	struction Texte		Année de la source de la donnée : pertinent pour les nouvelles données.		
	Bâtiment MultiPolygone (	Bâtiment MultiPolygone Dim3				
	Nature Liste					
				Valeurs de 'Nature' Inspire supplémentaires :		
		[Arc de triomphe]		[Auvent]		
		[Arène ou théâtre antique]		[Hangar]		
		[Chapelle]		[Mosquée] >> PAI BDUni		
		[Château]		[Synagogue] >> PAI BDUni		
		[Eglise]		[Temple] >> PAI BDUni		
		[Fort, blockhai	us, casemate]	[Habitation troglodytique] >> PAI BDUni		
		[Indifférenciée	]			
		[Industriel, ag	ricole ou commercial]			
		[Monument]				
		[Serre]				
		[Silo]				
		(Tour, donjon,	moulin]	Inspire : Valeur scindée en deux autres valeurs		
		[Tour, donjon]	Δ			
		[Moulin à vent	] 🍑			
		[Tribune]				



## **Modelling approach**

- Why no UML model ?
  - Not in the missions of the Working Group
    - Mission was to decide on content
  - Not (yet) in the IGN culture
    - UML is not a "reflex" among IGN staff
  - UML model not seen as useful
    - New product in simple structure
      - No inheritance
      - Few associations
    - => graphical representation not so useful
  - May come in future

## Flexibility regarding INSPIRE

- INSPIRE has significantly influenced the design of our new product
- But there will remain many differences or even discrepancies between BD
   UNI v2 and INSPIRE
  - Repartition in themes is not the same
    - Example: Ferry crossings are
      - in Water Transport Network in INSPIRE
      - In Road Transport Network in BD UNI v2
  - Missing attributes, additional ones
  - . . . . .



# Why adopting INSPIRE (sometimes)

Reason	Examples	Result
Avoid « wrong » transformations. Ensure minimum quality of INSPIRE data. INSPIRE as reasonable constraint	Railway station captured as area (instead of POI)	
INSPIRE helps us to  « push » user  requirements. INSPIRE as an opportunity.	Enrichment of theme Buildings  Processing of Geographical  Names	



## Why not (always) adopting INSPIRE

- INSPIRE not the main driver;
  - Main driver: user requirements
  - Starting point was specification of old product and not the INSPIRE data models
- No need to adopt INSPIRE "natively" in production if transformations don't raise issues
- INSPIRE not always seen as good practice
  - Example: Transport Network
    - in INSPIRE, transport properties are feature types attached by linear referencing to the transport objects
    - In our source data, transport properties are attributes directly carried by the transport objects
    - Easier to manage in production and to use by GIS
- \*
- => INSPIRE modelling approach was not adopted



## Why not (always) adopting INSPIRE

#### **■** Take into account production constraints:

- INSPIRE does not mandate capture of new data
- But INSPIRE pushed us to enrich our new product (e.g. BU)
- Enrichments limited to
  - What is considered as useful
  - What is considered as (more or less) feasible, e.g. more collaborative capture or search for new partnership
- More flexible specifications
  - Core content: with some quality measure and guarantee
  - Extended content: included in the model but no guarantee



## **Next steps**

- Validation:
  - Production of test data on a sample of territory
  - To be submitted to users
  - Data specifications to be revised if necessary
- Work on external products
- Transformation to INSPIRE
  - New matching tables
  - Run again transformation process
  - Check if no remaining (or new) significant issue