



# How to use the INSPIRE directive to manage your geodata?

6th September 2017



**INSPIRE** Conference 2017



# Who are we?


---



A french company




A web-platform (SaaS)



A team

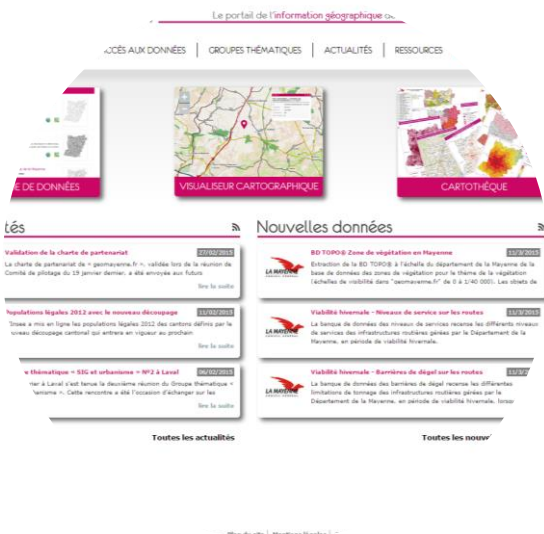


# Let's begin with two champions





# Two different scales...



geomayenne.fr



The Greater Lorient  
Community



# geomayenne.fr



geomayenne.fr LA MAYENNE Le Département

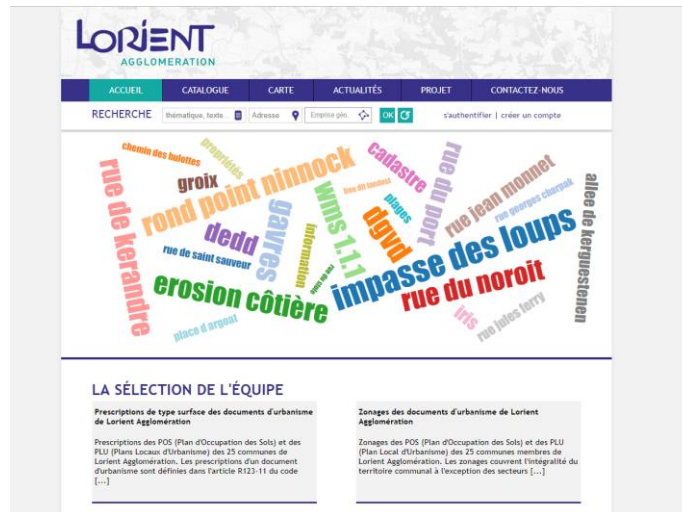
725 catalogued data on [geomayenne.fr](http://geomayenne.fr)

100% of metadata concerned by the INSPIRE Directive are compliant


100% of these data can be viewed and downloaded



# The Greater Lorient Community



**LORIENT**  
AGGLOMERATION

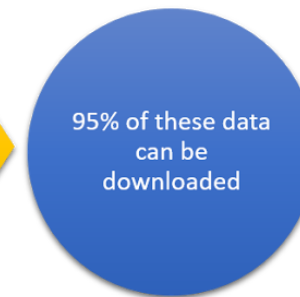


705 catalogued data

100% of data released  
internally and to the  
municipalities members of  
[GéoLorient](#)



65 open data on the regional  
platform [GéoBretagne](#)



95% of these data  
can be  
downloaded





# Behind the scenes : a vision

---



Easy Access to geodata!



# Three tips (just for you)

---



An inventory up-to-date,  
documented, exhaustive  
One catalog per use



Interoperability is the key


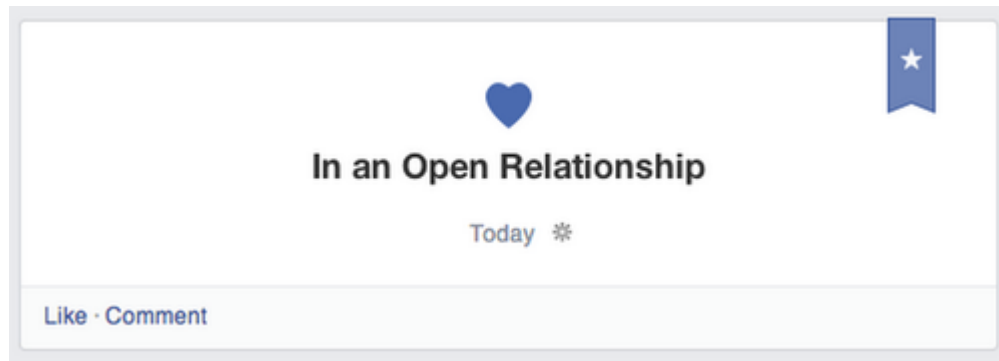


The INSPIRE compliance :  
the mean to an end, not an  
objective in itself





# Relationship with Open Data





# Thank you for your attention!

[www.isogeo.com](http://www.isogeo.com)

[contact@isogeo.com](mailto:contact@isogeo.com)



Clotilde Pinault  
Marketing Manager



Valentin Blanlot  
Product Manager